

Consulting Engineers P.O. Box 8722 - 00200 NAIROBI

Tel:+254726674659

Email:Stephen.mutinda@yahoo.com

## AND

## **FARM PRACTICE INITIATIVE**

## WATER MAPPING AND IRRIGATION DEVELOPMENT PLAN

## **FOR**

## **MULALA DIVISION IN MAKUENI COUNTY**

Financed by







## **Contents**

1.0 INTRODUCTION.	4
1.1 AUTHORITY OF THE REPORT	5
1.2 PROJECT BACKGROUND	5
1.2.1 HISTORY	5
1.2.3 PROBLEMS AFFECTING THE PROJECT AREA	5
1.2.4 CONSTRAINTS TO AGRICULTURE PRODUCTION IN THE AREA	6
1.3 OBJECTIVES OF THE CONSULTANCY AND SCOPE OF WORK	7
1.3.1 CONSULTANCY AND ITS OBJECTIVES	7
1.4 WATER AND INFRASTRUCTURE	8
2.0 SOCIO- ECONOMIC CONDITIONS.	8
2.1 POPULATION	8
2.2 POVERTY LEVELS.	8
2.3 INCOME AND EXPENDITURE.	9
2.4 EDUCATION	9
2.5 DOMESTIC WATER SUPPLY AND SANITATION	9
2.6 FOOD SECURITY	9
3.0 SOCIO-ECONOMIC ANALYSIS OF THE SCHEME AREA	10
3.1 GENERAL	10
3.2 PURPOSE OF THE STUDY	11
3.3 ANALYSIS	11
3.4 SOCIAL INFRASTRUCTURE	11
3.5 DEMOGRAPHIC INFORMATION.	11
3.6 INFORMATION AND COMMUNICATION TECHNOLOGY AND DEVELOPM	
(ICT)	
3.7 WATER SUPPLY AND SANITATION	14 
3.8 LEVEL OF EDUCATION	
4.0 IRRIGATION AREA CHARACTERISTICS.	
4.1 WATER RESOURCES	
4.2 CLIMATE AND RAINFALL.	
4.3 SOILS AND LAND SUITABILITY	
5.0 EXISTING AGRICULTURE	
5.1.2 CROPS	
5.1.3 PRESENT FARMING PRACTICES	
5.1.4 LABOUR	17

5.1.5 CROP YIELD AND PRODUCTION.	17
5.2 AGRO-ECONOMY	18
5.2.1 MARKETING	18
5.3 EXISTING AGRICULTURE SUPPORT SERVICES AND INFRASTRUCTURE	18
5.3.1 EXTENSION	18
5.3.2 CREDIT	18
5.3.3 INPUT SUPPLY	18
5.3.4 FARM MACHINERY	19
5.3.5 POST HARVEST FACILITIES AND PROCESSING	19
6.0 ENVIRONMENTAL IMPACT ASSESSMENT	19
6.1 ENVIRONMENTAL, HEALTH AND SOCIO-ECONOMIC IMPACTS	19
6.1.1 POSITIVE IMPACTS	19
6.2.2 NEGATIVE IMPACTS	20
6.2 MITIGATION MEASURES	20
7.0 WATER REQUIREMENT AND AVAILABILITY	21
7.1 WATER REQUIREMENT	21
7.1.1 CROPS	21
7.1.2 REFERENCE CROP EVAPORATION, ETO	22
7.2 CROP WATER REQUIREMENTS. ETCROP	22
CROP WATER REQUIREMENT, ETCROP	22
7.3 NET IRRIGATION REQUIREMENTS (NIR)	23
7.4 GROSS IRRIGATION REQUIREMENTS (GIR)	
7.5 SCHEME WATER REQUIREMENTS (SWR)	24
8.0 PROJECT COMPONENTS AND DESIGN	24
8.1.1 PROJECT COMPONENTS AND DESIGN	24

3.1.2 STABILITY OF DAM	24
0.0 PROJECT COSTS	25
9.1 DESCRIPTION OF WORK ITEMS AND QUANTITIES	25
10.0 INVESTMENT COST FOR VARIOUS OPTIONS IN MULALA	27
I. MASAANI EARTH DAM AND ASSOCIATED IRRIGATION SYSTEM (50 ACRES)	27
2.MAKINU SPRING PROTECTION AND USE FOR IRRIGATION (25 ACRES AI ALSO DOMESTIC USE)	
3. IIANI EARTH DAM AND ASSOCIATED IRRIGATION SYSTEM (20HA)	28
11.0 CONSTRUCTION AND MAINTENANCE	29
11.1 GENERAL	29
GENERAL DESCRIPTION OF THE PROJECT	29
PLANNING STAGE	29
EXCAVATION STAGE	29
EMBANKMENT CONSTRUCTION	30
11.3 COMPACTION	30
PRECAUTIONS BORROW PITS SELECTION	30
I1.7 WATER MANAGEMENT	30
I1.8 TRAINING	30
11.9 FINANCIAL MANAGEMENT.	31
12.0 REFERENCES	31

## 1.0 INTRODUCTION.

The irrigation development plan shall cover in detail the total area to be developed in acres and water availability to be harnessed by rain water harvesting by dams .The plan will also develop a cost estimate for the proposed project.

#### 1.1 AUTHORITY OF THE REPORT

This Report has been prepared in compliance with the Terms of Reference (TOR) for Consultancy Services for preparation of Irrigation development plan in Makueni, Kitui and Machakos between National Joylep Enterprises Limited and Farm practice Initiatives (FPI) dated 15th August 2012). The report presents detailed designs of the project components and is accompanied by tender documents.

#### 1.2 PROJECT BACKGROUND

#### **1.2.1 HISTORY.**

The County has three climatic zones, semi-arid arid and very arid. The characteristics of these zones are as follows:

- Semi-arid zone IV: This covers parts of Mbooni hills. Rainfall here is 250-650 mm per annum.
  - Very Arid Zone VI: This area covers Kibwezi, Makindu and Mulala divisions which is nearly 65% of the district area. The rainfall here is between 150 and 250mm

The study area belongs to Agro ecological zone IV Mulala division which is the study are belongs to Agro ecological zone IV and is characterized by high temperatures and for realization of food security irrigation is necessary as the area has good soils for agriculture and irrigation is necessary.

#### 1.2.3 PROBLEMS AFFECTING THE PROJECT AREA

The area experiences a number of problems, key among them being:

- Food insecurity due to low agriculture production a majority of households are net buyers of staple foods (maize and sorghum grains and cassava chips). Food relief is common in the area;
- High poverty levels over 50% of the population in the project area, which is rural, is poor, with income levels below USD16 per month;
- High unemployment rate due to lack of employment opportunities in the area such as industries, large scale agriculture projects, etc;
- Low levels of education an indication of incapacity for investment in development activities:
- Poor health –as illustrated by high morbidity due to malaria and water borne diseases and HIV;
- Lack of potable water.

 Inadequate water supply in the Bisanadi River hampers expansion of the scheme although land resource is in plenty

The development of irrigation infrastructure in these areas would make it possible for the local communities to draw economic benefits from the water resources harnessed from the streams where the local community does not have the capacity to harness this potential. This would assist in addressing some of the above problems in the project area, in addition to contributing towards regional and national development.

### 1.2.4 CONSTRAINTS TO AGRICULTURE PRODUCTION IN THE AREA

Identified constraints affecting both rain-fed and small scale irrigation activities in the area and district at large include:

- Inadequate and unreliable rainfall;
- Lack of irrigation system for crop production.
- Dependency on relief food.
- Improper and inadequate use of farm inputs hence low unit land productivity;
- Inadequate extension services;
- Inadequate and inaccessibility to credit services (limited credit services for agricultural activities);
- Inadequate farm power and mechanization;
- Insufficient and improper plant protection pest and diseases often reduce quantity and quality of agricultural produce and include maize stalk borer, maize weevil, larger grain borer, maize streak virus, cassava brown streak disease;
- Shortage of farm labour leading to untimely farm operations (fishing and mining industries attract more labour leaving agriculture with few workers);
- Poor farm road networks and crossing bridges, in places.

## The major constraints however are:

- Inadequate and unreliable rainfall;
- Inadequate water resources;
- Lack of irrigation system for crop production.

### 1.2.5 Opportunities.

Despite the above outlined constraints, the project area sits on enormous opportunities which if sustainably utilized would improve the livelihoods and incomes of the inhabitants of the area and some of the opportunities include:

- Suitable land and topography for irrigation that would not require a lot of land grading, hence relatively low cost;
- Suitable soils for growing a variety of crop species;
- Unemployed human resource (unemployment is high in the area);

 Ready market for produce since the area as well as the Machakos region is deficient in food production and vegetables, among others.

Recent positive developments, among others, likely to spur and support agriculture and other development activities in the area include:

- Rural electrification most centres are either already connected or in the process;
- Roads improvement this has been picked with funds from the county councils, Constituency
- Development Funds and Kenya Rural Roads Development Authority;

### 1.3 OBJECTIVES OF THE CONSULTANCY AND SCOPE OF WORK

## 1.3.1 CONSULTANCY AND ITS OBJECTIVES

- The purpose of the study is first to assess the irrigation potential of the area and cost of investment in the area .The irrigation potential will be in terms of acreage.
- To identify and assess the viability of opportunities for investments in irrigated agricultural production within areas identified in the project area via delineation of irrigable area and formulation of an optimum irrigation development plan for Mulala on the basis of available natural and other resources.

#### 1.3.2 TECHNICAL APPROACH AND METHODOLOGY

- Mobilization and inception.
- Data collection, review and preliminary assessment.
- Formulation of an optimum development plan.
- Proposed sites.

#### 1.3.3 START UP ACTIVITIES.

- Site meeting with the community and Farm practice initiative staff.
- Reconnaissance.
- Propose dam sites.

#### **1.3.4 TOPO – SURVEY.**

Topo- maps (1:50,000)-Survey of Kenya

#### 1.4 WATER AND INFRASTRUCTURE.

Water is scarce due to few reliable water facilities (dams,pans). Water shortages are common in Mulala division. For irrigation purposes, considerable development is feasible through harvesting of flood water. The residents of the area mostly get their water from for domestic use from wells sunk in sand in rivers.

The project area is served by earth roads that require frequent maintenance and are difficult to navigate in wet seasons. The implications for irrigation development is that potential investors have no incentives to exploit irrigation potential and the low farm gate prices that farmers obtain for their irrigated agriculture produce. Communication is fair in the project area as the telephone network in Makueni is fairly developed with over 4 networks (Safaricom, Airtel, Orange and Telkom).

Energy is insufficient as Electricity supply is from national grid is only available in Market place only. The domestic energy needs are met by use of firewood 5000 household but the vegetation is till inadequate to supply fuel.

Emali town which is the nearest town has limited industrial activities but its strategic central location among the arid districts provides an exceptional opportunity for establishment of Agro- based industries, if the available raw materials are properly harnessed. Although there are 4 financial institutions currently operating in the county, the sector is still greatly underdeveloped and loans and credit facilities for farmers and potential traders are very limited.

#### 2.0 SOCIO- ECONOMIC CONDITIONS.

#### 2.1 POPULATION

Makueni district is inhabited by among other groups the Kamba community. The project will benefit 5000 households in the project are if implemented directly

#### 2.2 POVERTY LEVELS.

Poverty is widespread and afflicts nearly 71% of the Makueni county population. The contribution to national poverty level is 0.1. The poverty levels for rural and urban areas are equal at (54%) and (55%) respectively. The main factors causing poverty are listed

as poor livestock marketing, inappropriate land tenure and pasture management, and lack of credit services, frequent droughts, underdeveloped, infrastructure and illiteracy. The income per capita is estimated at kshs 34.

#### 2.3 INCOME AND EXPENDITURE.

Highest average monthly income levels are in Maakueni town at Ksh 10,614 (2001). Proportions of persons on wage employment were estimated at 35%.

The sector contribution to house hold income is as shown in table 4.1 below.

Table 4.1: Sector Contribution to household income (%)

Sector	Household income (%)
Agriculture	20
Wage employment	5
Rural self-employment	70
Urban self employment	5

Source: Makueni District Development Plan

#### 2.4 EDUCATION

In Makueni, literacy levels though moderate (52% in males and 48% in females) average years of school attendance is very low (3.5 years) this translates to limited skills and knowledge to pursue livelihoods out of the traditional livestock sector.

At primary school level, the ratio of teacher to pupil is 1:36 while at secondary school level; the corresponding ration is 1:19. The district has 2 secondary schools.

#### 2.5 DOMESTIC WATER SUPPLY AND SANITATION

Access to portable clean and safe water and proper sanitary facilities is of key importance to any human being. In Makueni county district, about 500 households have access to piped water and 3000 have access to potable water. The district has one permanent river, boreholes. Average distance to watering points is 1km with average time to water points estimated at 2 hours. Pit latrines are the commonest form of sanitation facilities in the district at 25%.

#### 2.6 FOOD SECURITY

The cyclical droughts experienced in the County have severely hampered efforts to improve the food security situation in the County. Household crop production is

currently of little significance to household food security as over 98% of cereals are imported from high potential neighbouring counties of Machakos and Kajiado district. At the same time, food prices sky-rocket due to high cost of transportation.

Consequently, there is continued reliance on relief food distribution and the Food for Work Programmes run by the World Food Program, Word vision and German Agro Action. The most vulnerable groups are the poor, the landless, the aged and the disabled (approximately 1,647 persons). The poor segment who rely on seasonal casual wage labour activities are also predisposed to idiosyncratic shocks such as diseases, limiting their productivity and participation.

#### 3.0 SOCIO-ECONOMIC ANALYSIS OF THE SCHEME AREA.

#### 3.1 GENERAL

The Socio-economic Study was carried out with the objective of analyzing the existing socio-economic situation of the project area in regard to identifying and assessing the viability of opportunities for investments in irrigated agricultural production within the region.

The socio-economic survey was undertaken in all the potential areas for irrigation and the drainage areas to ascertain the socio-economic situation in the area including issues related to social infrastructure, economic activities carried out by the locals, land tenure system, land use, gender issues, beneficiary participation, problems faced by farmers, as well as individual experience and other social economic issues.

#### 3.2 PURPOSE OF THE STUDY

The purpose of the study was to identify and asses the viability of opportunities for investments in irrigated agricultural production within Mulala division in Makueni county with a view to stabilizing food production, improving land and water resources productivity, facilitating economic empowerment of local communities and establishing a foundation for development of agribusiness. This will be achieved through the delineation of irrigable area and formulation of an optimum irrigation development plan f on the basis of the available natural resources.

The consultant administered questionnaires in the project area using enumerators who were taken through training before they were sent to administer the questionnaires in various areas within the project area.

#### 3.3 ANALYSIS

The survey was carried out using the households as the primary sampling unit. The questionnaire gathered information on the following aspects:

- Social infrastructure of the area.
- Economic activities carried out by the locals.
- Land tenure system.
- Demographic information
- Water use and sanitation
- Land use.
- Beneficiary participation
- Settlement patterns.
- Marketing.
- Gender and development.

#### 3.4 SOCIAL INFRASTRUCTURE

#### Socio-Economic Activities

The main economic activity in the area is agriculture where the locals practice farming under irrigation. There are also those who practice pastoralism. The farming practiced by the locals is usually small scale subsistence farming and livestock production.

The cash crops grown include sugarcane. The food crops include maize, beans, Irish, onions, potatoes, sorghum, millet, sweet potatoes, butternuts, and cassava. The locals trade in the crops grown in the area and hence the sources of income include trade, commerce, tourism, informal sector and employment mostly in the public sector.

#### 3.5 DEMOGRAPHIC INFORMATION.

Demographic information captured information on sex, age, marital status level of education and area of residence. The survey was carried out in the entire scheme. The

sample size of the survey was 48 respondents. Those interviewed were either household heads, or any adult found within a homestead.

#### Household heads

Among the respondents interviewed 67% household heads were men and 21% were women. The rest 12% were not household heads. Men headed households is common phenomenon in most Kenyan families especially in the rural areas.

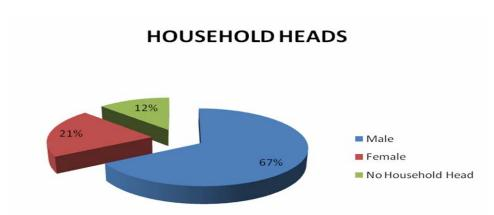
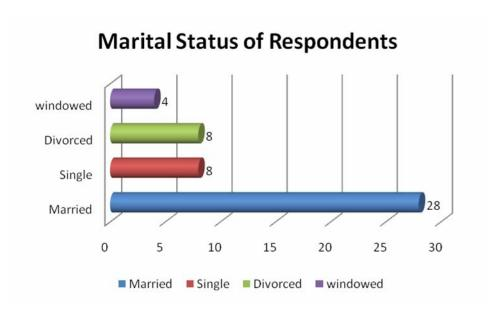


Fig 5.1: Household Heads Gender.

#### **Marital Status**

The marital status of all respondents in the survey area was solicitated. The marital status was classified into 4 categories married, single, divorced and widowed. The survey showed that 58% of the respondents were married, 8% are widowed, 17% are single and 17% of the respondents were divorced. Some of the respondents refused to disclose their marital status and this was at 0.5%.



## Fig 5.2: Marital Status of Respondents

## **Family Size**

The survey carried out on the family size indicates that most families comprise of 5-10 members. The 1-5 bracket comprised of 31% of the respondents, 5-10 was the most prevalent family size with 63% and the remaining 6% comprised of members of the family with over 10. This is a common phenomenon in the Kenya rural families.

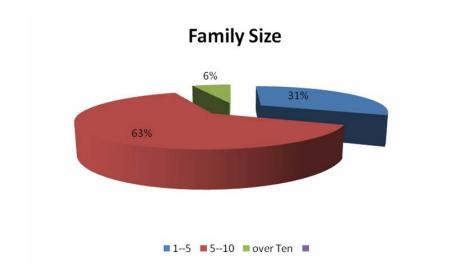


Fig 5.3: Family Size.

# 3.6 INFORMATION AND COMMUNICATION TECHNOLOGY AND DEVELOPMENT (ICT)

Information and Communication Technologies (ICTs) are tools that build human network, increase public awareness and provide access to information and knowledge for the use by the people. ICT consists of range of communication media and devices such as telephone, video, television, internet, computer, fax, print, radio etc. The demand for information and knowledge is increasing and that the information must be timely, relevant, easily accessible, understandable and affordable.

The telephone network in Mulala is fairly developed with over 4 networks (Safaricom, Airtel, Orange Telkom). There is need to establish internet services in Mulala divisions hence the need to establish a resource centre with adequate computers and other information services. This will help in marketing products and also provide the information with economic value to the community. ICT is important health

management, natural resources management, partnership, education, rural women empowerment, youth empowerment, sustainable poverty reduction, because people get to access the knowledge and information that is relevant and available.

#### 3.7 WATER SUPPLY AND SANITATION

Access to potable clean and safe water and proper sanitary facilities is of key importance to any human being. The project area is characterized by adequate access to water from Rivers in which wells are sunk in sand. This water is usually not treated and hence poses a threat to the locals living in the scheme.

Sanitary conditions are key to any human settlement as they have direct impact on the environment and health of the inhabitants.

#### 3.8 LEVEL OF EDUCATION

In the survey carried out, majority of the respondents had only received primary school level of education. Those at the colleges/University represented just 4% of the respondents interviewed. 19% had received education only to the secondary level, 52% which represented the highest had education to the primary level whereas 25% had not attained any level of education. This is shown in the Figure below.

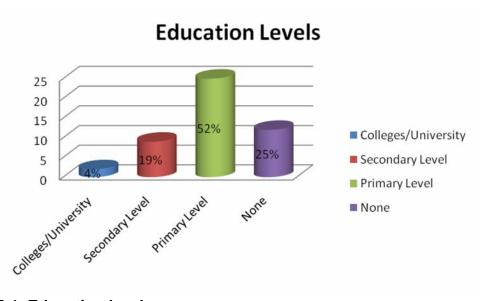


Figure 5.4: Education levels

Education attainment is an important indicator of socio-economic development and the capacity of people to participate in development activities. According to the survey carried out, most households had between 1 – 5 children in primary school and all the households interviewed had 120 students in primary school level. Households with children in secondary schools were only 8 with between 1-2 children in school, whereas those with children in colleges/University were only 2 with a maximum number of 2 of the respondent's families. See table below.

Table 5.1: Education levels.

Education Level	No. of children in the Households
Colleges/University	4
Secondary	12
Primary	120
None	30

## 4.0 IRRIGATION AREA CHARACTERISTICS.

#### 4.1 WATER RESOURCES

Mulala area has various sites which are suitable for harnessing flood water for irrigation purposes by construction of dams across rivers. In addition there is a potential a site which has a permanent spring in which spring protection can be done and the water utilized for irrigation purposes. Details of the proposed site shall be included in part 2 of this report on method of irrigation for adoption and the cost attached to the proposals.

#### 4.2 CLIMATE AND RAINFALL.

General climatic information (humidity, temperatures and rainfall) had been collected from the District Irrigation Officer for Makueni county.

#### 4.3 SOILS AND LAND SUITABILITY

Irrigation and agriculture production potentials are given in terms of soil suitability according to the soil conditions within the basin. Agro-ecological zones IV and V suitable for marginal crop production and a high livestock production potential. The project area falls in AEZ IV.

#### **5.0 EXISTING AGRICULTURE**

## **5.1.2 CROPS**

In Makueni County there are a few pockets where rain fed agriculture is practiced. The crops grown are maize, beans, bananas, tomatoes, cotton, kales, mangoes, cowpeas, cassava, onion, sweet potatoes, pawpaw, pigeon, and peas..

#### **5.1.3 PRESENT FARMING PRACTICES.**

Rain fed agricultural production is low, in the arid project area.

a) Land preparation

Land preparation is mainly carried out by manpower and to a small extent, tractor power.

b) Planting

Planting is mainly done by hand for all the crops. Most of the horticultural crops and fruit crops are first grown in the nursery after which they are transplanted to the fields.

c) Weeding

Weeding is mainly done by hand using hoes or *jembes* and there are usually two weeding sessions per growing season. First weeding is 2-3 weeks after germination and the second weeding is before flowering.

## d) Application of farm inputs

Traditional cultivars, no fertilizer or chemical pests, disease and weed control. Fallow periods are used and minimum conservation measures applied.

## f) Soil and water conservation

In the highland areas, soil erosion is also a major concern, especially on mountain slope of Mt.Kenya where the soils are more erodible. Soil and water conservation measures on cropland are needed in this area. Most important is a good soil cover to reduce the surface runoff and evaporation loss and to store a sufficient amount of water for rain fed crop production. In the midlands situated in the semi-arid areas, the main constraint to natural resource use is the insufficient soil moisture to support pasture and crop production. Irrigation development is largely dependent on the catchment conservation in the highlands. Maintaining good grass cover on the grazing land minimizes water loss by runoff and erosion, and as a consequence increases grazing land productivity. The main problem is how to find a catchment conservation programme and make an agreement with the upstream users to guarantee a minimum flow discharge during the dry period (Liniger, 1995). Solutions

to the catchment conservation problems currently experienced by the people in the basin thus require an integrated approach.

#### **5.1.4 LABOUR**

Manual labour with hand tools are used in production. Irrigation and drainage improvements increases labour requirements in agriculture and hence enhance employment opportunities. Labour will be sourced locally as the area has very low employment opportunities. The labour force was estimated 13,942 with 6,998 being female and 6994 being male. The population working in agriculture was estimated at 6,500.

## 5.1.5 CROP YIELD AND PRODUCTION.

## a) Crop yield

The area of arable land is 56 km<sup>2</sup> with that of non-arable land being 9761 ha. Main constraint is lack of enough water.

## b) Total Crop production

Average farm size is 2 acres. Total acreage under food crops 1200 acres with non for cash crops. The region is not self sufficient in food production, and food is importation from neighbouring Machakos and Kajiado.

.

#### **5.2 AGRO-ECONOMY**

#### **5.2.1 MARKETING**

Agricultural production is mainly for subsistence with little surplus produce for sale. Marketing takes place at farm levels or local market centres. Majorly marketing is done individually. In remote areas, where most people are poor and sparsely distributed there are no favorable markets. Buyers come as far as Mulala with pickup vehicles to buy the produce. The available market outlets include farm gate, nearest market, nearest big market (major towns such as Emali, Wote). The choice of market outlet depends on the produce, production level, farm gate prices, transport infrastructure, middle men and availability of transport.

.

## 5.3 EXISTING AGRICULTURE SUPPORT SERVICES AND INFRASTRUCTURE

5.3.1 EXTENSION

There are inadequate extension services.

#### **5.3.2 CREDIT**

Need for credit in the project area is low since agricultural production is at subsistence level. Most crop enterprises do not attract agricultural financiers. The constraints to credit availability for infrastructural development in the project area that have been noted include:

- A lack of a common understanding of the group guarantee concept at the project area, group and household levels.
- Weak farmers' organization leading to poor marketing strategies.
- Farmers reluctant to repay the loan in hope that it would be waived.
- Low profitability attributed to low production levels and low farm-gate prices
- · Lack of credit institutions within the district.

#### 5.3.3 INPUT SUPPLY

The major farm inputs that may be of concern to farmers include certified seed (mainly maize and beans), pesticides and fertilisers. Being a semi arid area with little farming activities, the area lacks agency to supply farm inputs. Constraints to agro-input supply include:

- Verv little market
- Lack of credit support to agro-input dealers to buy enough inputs and to put up sufficient facilities such as secure stockist shop;
- Inadequate training to agro-input dealers and the farmers.

#### **5.3.4 FARM MACHINERY**

Use of tractor services in Makueni County is below 5% and majority of farmers rely on oxen power for land preparation.

#### 5.3.5 POST HARVEST FACILITIES AND PROCESSING

There are no post-harvest facilities within the project area and therefore farmers store their produce in locally assembled granaries. Processing of agricultural products and value addition in the district is limited to posho mills for maize, sorghum and millet.

#### 6.0 ENVIRONMENTAL IMPACT ASSESSMENT

## 6.1 ENVIRONMENTAL, HEALTH AND SOCIO-ECONOMIC IMPACTS

The main environmental impacts from the project are associated with clearing of the vegetation at dam sites.

#### **6.1.1 POSITIVE IMPACTS**

The positive impacts include:-

- Water will be easily accessible for community, thus releasing more time to other more economically productive activities.
- In some areas conflicts arising from watering point will be alleviated by provision of watering points.
- Water provision will go a long way in alleviating poverty in the area.
- Increased yields- When irrigated, yields of conventional crops, (crops grown on both dry land and irrigated land) are commonly increased two to three folds
- Crop diversification- Irrigation makes possible production of a broader range of crops, many of which are considered specialty crops, (crops that are generally not viable under dry land agriculture). These are typically higher value crops such as maize, beans, peas and potatoes.
- Stability- Irrigated crops yields are more stable and reliable, resulting in greater income stability and food security.

Diversity.-Irrigation fosters diversity in farm production.

#### **6.2.2 NEGATIVE IMPACTS**

Negative Impacts associated with the canal construction are:

- Loss of existing habitats in the alignment profile and embankment areas.
- Availability of water can lead to over-application in the irrigation fields leading to water lodging and development of wetlands
- Loss of flora and fauna resulting from construction of the canal.
- Increased risk of accidents during the construction phase of the project
- Various detrimental impact associated with the construction phase include noise and air pollution, soil disturbance which could result to soil erosion, spillage of chemical pollutants.
- Water quality could be affected during the construction phase.
- Conflict between the construction workers and the local people. This
  could occur with the causes of difference in habits and lifestyles,
  incomes and encroachment of construction workers to local cultural or
  traditional values.

#### **6.2 MITIGATION MEASURES**

In order to prevent and mitigate the predicted impacts, an Environmental Management Plan (EMP), including measures for impact mitigation, project monitoring and strengthening management capacity is required. These measures are outlined below

- Provision of adequate sanitation in the area surrounding the furrow alignment to avert any risk of water contamination
- Conducting geological and hydrological investigation before construction in order to limit canal erosion
- Frequently organizing meetings with local people for public consultation for adequate information to the Project Affected Peoples (PAPs), so that they could prevent and control the passable adverse impacts on their living and production conditions
- Frequently conducting environmental monitoring programs to evaluate the possible changes in environmental quality and provide for the client and the contractors, sufficient information on the environmental aspects, so that the proposed measures could be applied timely to mitigate the impacts created during the construction and operation phase of the project
- In order to mitigate impacts and deterioration of living environment, suitable vegetation (grass, trees) shall be planted on the canal reserve in order to protect the bank of the furrow line

- Any borrow site out site the impoundment area should be made good to its original status upon the completion of the canal so as to avert accidents that may arise.
- Setting up a water quality-monitoring plan for assessing the change in the water quality. Regular soil sampling and analysis to ascertain continued use for irrigation. Both the water and the soils should be analysed periodically (3-5 years interval). This is because of the few changes likely to occur in both nutrient accumulation and texture, because of change of environment due to water availability. The possible intensive cultivation likely to take place in this area as well as changes in the river up-front will make some changes in the environment, which necessitates the need for periodical analysis.
- Construction of drainage lines to get rid of access water from the irrigation fields.
- Proper supervision and scheduling of construction activities will minimize risk of chemical contamination and accidents during the construction phase of the project.

#### 7.0 WATER REQUIREMENT AND AVAILABILITY.

#### 7.1 WATER REQUIREMENT.

#### **7.1.1 CROPS**

Farmers in Makueni County, grow several crops where crop rotation is practised with maize being the 80% of the first crop followed by a legume and some other cash crops. Maize is majorly recommended with the sole purpose of enhancing food security in the area. For various reasons, including water application regimes and pest/disease control all farmers in one row are encouraged to plant similar crops together. Crops grown by farmers include onions, tomatoes, bananas, and sugarcane and water melons. Other crops grown in the scheme include groundnuts, chillies and range of vegetables.

The cropping pattern adopted by farmers in the scheme is as follows:

• January/February – April: Onions

March-June
 Maize

• July/August-December: Tomatoes/Water Melons

Though the above cropping pattern has been adopted by farmers, it is unlikely, as already is the case in similar irrigation schemes in the area, that there will be a fixed irrigation pattern on which water requirements can be based at any one time during the year.

Consequently, the Consultant has decided to use an average crop factor, Kc, of 0.9 as is common practice under such circumstances.

## 7.1.2 REFERENCE CROP EVAPORATION, ETO

Reference has been made to analysed and published data by T Woodhead (1968) with respect to the evapotranspiration, ETo. This has been done since there is no nearby representative weather station within the scheme area.

The ETo for the driest months of June to September has been employed. The average monthly open evaporation for these months is 225mm/month (209-241mm), thus the daily evaporation is 7.5mm/day and using a Kpan of 0.8.

ETo= Kpan x Epan

Where Kpan-evaporation pan constant

Epan-open pan evaporation (mm)

ETo=0.8 x 7.5=6mm/day

#### 7.2 CROP WATER REQUIREMENTS. ETCROP

The crop water requirement has been determined using the following relationship:

ETcrop =  $Kc \times ETo$ 

ETc = crop evapotranspiration or crop water requirement for a certain period

ETo = reference evapotranspiration for same period

Kc = crop coefficient for same period.

The ETo, as mentioned above, are for the dry and sunny months of June to September (= 6 mm/day) and Kc, as mentioned above is 0.9 (average for the various crops), which gives;

ETcrop =  $0.9 \times 6=5.4 \text{ mm/day or } 0.625 \text{l/s/ha}$ 

## **CROP WATER REQUIREMENT, ETCROP**

The effect of the crop characteristics on crop water requirements is given by the crop coefficient (Kc) which represents the relationship between reference (ETo) and crop evapotranspiration (ETc). Values of given Kc are shown to vary with the crop, its stage of growth, growing season and the reference crop evapotranspiration in 10 days periods.

ETc is computed as follows:

$$ETc = ETo * Kc$$

ETc = crop evapotranspiration or crop water requirement for a certain period

ETo = reference evapotranspiration for same period

Kc = crop coefficient for same period

The ETo, as mentioned above, are for the dry and sunny months of June to September and January to March.

The average ET crop was found to be 5.4mm/day or 0.625l/s/ha in the driest months.

## 7.3 NET IRRIGATION REQUIREMENTS (NIR)

The Net Irrigation Requirement (NIR) is determined as follows:

NIR = ETcrop – Pe

Where Pe=part of the rainfall which is effectively used by the plant. Since there is very little or nil rainfall for the months under consideration, effective rainfall has been considered as zero, which means the crop water requirement will be met 100% by irrigation then Pe=0

Therefore: NIR=ETc=5.4mm/day

## 7.4 GROSS IRRIGATION REQUIREMENTS (GIR)

The gross Irrigation Requirement (GIR), is determined as follows:

GIR = NIR/Irrigation efficiency

An overall irrigation efficiency of 95% has been considered for the proposed drip irrigation system, which lies within the recommended range of (90%-95%).

Therefore: GIR = 5.4/0.95 = 5.7 mm/day

Or GIR = 0.625/0.95 = 0.658 l/s/ha

Take 0.658 l/s/ha.

## 7.5 SCHEME WATER REQUIREMENTS (SWR)

The scheme water requirement has been determined considering that all the farmers will be irrigating at the same time and at a discharge of 0.658 l/s/ per ha, the area to be irrigated shall be determined by detailed Engineering survey.

Using the following conversion whereby 1 acre =0.4046 ha,

#### 8.0 PROJECT COMPONENTS AND DESIGN

#### **8.1.1 PROJECT COMPONENTS AND DESIGN**

The project comprise of the following;

- A reservoir
- Mainline
- Sub main
- Drip lines
- A pump

The design component will depend on proposed sites.

#### 8.1.2 STABILITY OF DAM

The dam was checked against overturning and sliding.

Stability analysis against overturning:

The forces acting on the structure are

- Weight of the structure
- Hydrostatic pressure
- Uplift pressure
- Hydrostatic pressure from the tail water.

The analysis is done for a unit width of the dam, taking moment about the toe of the weir. Overturning moment should be less than resisting moment for the structure to be safe against overturning. The moment caused by the stabilizing forces is called  $M_s$  and the moment caused by overturning forces is  $M_o$ . The coefficient of stability (s) is the ratio  $M_s/M_o$ , thus

 $S = M_s/M_o$ 

To assure stability it is necessary it is necessary that s>1 or

## 9.0 PROJECT COSTS.

## 9.1 Description of work items and Quantities

## Works

The main works considered at this stage are:

- Earthworks.
- Concrete and stone or masonry works.
- Metal works/steelwork.
- Pipeworks-Mainly Pvc and GI

## Quantities

The Bill of Quantities for the various works have been derived from the designs and drawings and comprise various works as listed below:

## Reservoir./Earth dam

- Site clearance
- Earthworks( cut, fill, compaction)
- Fencing.

## **Conveyance system**

- Earthworks (excavation and fill)
- Pipe work (Pvc and GI)
- Concrete works.

## Infield system

Sub main and drip lines.

#### **Preliminaries and Generals**

Provision for RE requirements and related contract items.

#### **Rates**

Unit rates used for estimating the preliminary costs have been obtained from the following:

- Construction cost rates of the ministry of roads and public works (2007).
- Current construction contracts for works of similar nature.
- Prices from suppliers.

Allowances have been made for profits and overheads, labour, plant and machinery and waste margins as per ministry of public works recommendations as follows:

Preliminaries 3-5%
Profits and overheads 16%
Labour 19%
Plant and machinery, waste margins 5%

The rates used include VAT.

## 10.0 INVESTMENT COST FOR VARIOUS OPTIONS IN MULALA

## 1. Masaani earth dam and associated irrigation system (50 acres)

 Table 1
 Engineer's Cost Estimates

Bill no.	Description	Total cost (Kshs.)
1	Preliminaries and general items	2,000,000.00
2	Reservoir	15,250,000.00
3	Conveyance system	6,000,000.00
4	Infield system	10,000,000.00
5	Dayworks	200,000
	Subtotal	33,450,000
6	Contingency (10%)	3,345,000
	Grand Total	36,795,000

# 2.MAKINU SPRING PROTECTION AND USE FOR IRRIGATION (25 acres and also domestic use)

 Table 2
 Engineer's Cost Estimates

Bill no.	Description	Total cost (Kshs.)
1	Preliminaries and general items	100,000.00
2	Protection works	1,500,000.00
3	Conveyance system including a pump	3,000,000.00
4	Infield system	2,400,000.00
5	Storage	700,000.00
	Subtotal	7,700,000.00
6	Contingency (10%)	770,000.00
	Grand Total	8,470,000.00

## 3. liani earth dam and associated irrigation system (20ha)

## Table 3 Engineer's Cost Estimates

Bill no.	Description	Total cost (Kshs.)
1	Preliminaries and general items	1,500,000.00
2	Reservoir	11,250,000.00
3	Conveyance system	4,000,000.00
4	Infield system	10,000,000.00
5	Dayworks	150,000.00
	Subtotal	26,900,000
6	Contingency (10%)	2,690,000
	Grand Total	36,795,000

#### 11.0 CONSTRUCTION AND MAINTENANCE

#### 11.1 GENERAL

Operation and maintenance is a continuous process. The main and secondary canals requires good operation and maintenance practices. This is in order to ensure that every part of the canal meets the hydraulic requirements of the irrigating community. The operation and maintenance of the physical components of the irrigation scheme: - reservoir and drip lines.

#### GENERAL DESCRIPTION OF THE PROJECT

The major part of the dam construction consists of earthwork. The following is the description of principal components of the scheme.

- i Dam or spring
- ii Distribution lines
- iii Protection works.

## i) The reservoir

The construction of intake works components was determined after detailed surveys and design were done. The components includes the following:-

- Mainline
- Bottom width of the dam
- Top width of the dam
- Height of the embankment
- Protection works

A master meter which needs to be placed at the intake will be placed in a lockable chamber to determine the amount of water abstracted to comply with Water Resource Management Authority (WRMA). This is because, the community will be charged for the water abstracted. In addition, it is a requirement to ensure that the down stream consumers have access to water and the basic flow of the river must also be maintained because of the fauna and flora.

#### **PLANNING STAGE**

All the concerned data including detailed drawings shall be collected. The drawings should show the location of excavation, tipping and filling. No earthwork should be started unless the land has been acquired. The area should be cleaned of all trees, bushes and other objectionable materials.

#### **EXCAVATION STAGE**

The root of the dam shall be excavated as per the drawings. Excavation may be carried out by manual labour or by excavation machines. The rocky area should be excavated by hand quarrying or using equipments like jack hammers, pneumatic drilling machines etc.

#### **EMBANKMENT CONSTRUCTION**

The dam axis shall be marked by use of pegs at intervals of 5m.

#### 11.3 COMPACTION

The following tests are carried out while determining compaction

- a) Density moisture relationship of the soil
- b) Density of the soil in the field
- c) Moisture content

In order to achieve the required compaction by most economic means, the following shall be used:

- a) Type of compaction equipment- Smooth wheel roller or pneumatic tyred roller
- b) Thickness of loose layer for compaction 150mm.

#### PRECAUTIONS BORROW PITS SELECTION

While taking earth/soils from the outside borrow pits, the following precautions should be taken:-

- No borrow pit shall be dug within 50m from the toe of the dam embankment.
- Borrow pits shall normally be not more than 5m deep.

#### 11.7 WATER MANAGEMENT.

The community should form Scheme Committee to man the project. The scheme committee will be responsible for operation of the intake works. Off-takes from the main line to the blocks and farms will be responsibility of the Block committee leaders.

The scheme committee will at the same time be expected to plan and manage water distribution within the blocks. In accomplishing this, the committee will be assisted by the blocks committee leaders who will have an intimate knowledge of the farmers' irrigation requirements in each block.

#### 11.8 TRAINING.

The role of training farmers in irrigation water application and on farm water management practices though important but not taken up in the past, will become more critical in the future as irrigation technology and the problems associated with water scarcity become more complex in order to produce more per units of land and water consumed. To this end comprehensive training of farmers in irrigated agriculture and all those involved is of special importance.

Training of the water users in water wise use, on farm water application and management practices, waste control and minimization, training in operation and maintenance practices, and development of maintenance schedules. The training will

need to be carried out after implementation of the project though sensitization should commence during project implementation.

## 11.9 FINANCIAL MANAGEMENT.

It is advisable to set fees for water usage in order to ensure sustainability. This fee should be set by the community after setting up of water user association. The set fees should discourage wasteful use of water but not discourage use of the water by the disadvantaged.

The objective of introducing the Irrigation Service Fee (ISF) is to obtain cost recovery especially for the operation and maintenance costs of the conveyance system and the distribution system for the various users in the project area. The Scheme Management Committee should embrace on the policy that ensures that the system should generate its own funds to keep it in good working order. This cost recovery is to occur from system water users, in a manner and timing which reflects services obtained through the system. The procedures applied should provide a strong basis to assure the willingness to pay from all users. The Scheme Management Committee should ensure that the community understands that the ISF is a payment for a service, not a tax. In this respect, ISF is clearly a first step towards resources management at the local level by the local communities through the Irrigation Water User Associations (IWUAs), companies and institutions.

The ISF concept is perhaps the key vehicle to greatly contribute in the development of the following functions a Scheme Management Committee can possibly have at the main system level:

- a) Involvement in water allocation as part of determining the service at the block level and the willingness to pay for ISF.
- b) System maintenance through contributions in cash (ISF) and through labour at the block level.
- c) Conflict management and resolution at main system level and the prevention of farmer interference.
- d) Financial management, including reconciliation on operation and maintenance costs, fee collection and accounting.

#### 12.0 REFERENCES

- Madam Moham Das and Mimi Das Saikia (2011): Irrigation and water power Engineering, New Delhi
- FAO, D.B. Kraatz (1977): Irrigation Canal Lining

- R.S. Varshney, S.C. Gupta, R.L. Gupta (1979): Theory & Design of Irrigation Structures, Third Edition
- UNDP/FAO/AGRITEX Project ZIM/91/005 (1994): Irrigation Manual, Second Edition
- OVEN TE CHOW (1973): OPEN-CHANNEL HYDRAULICS
- Studies of Potential Evaporation in Kenya (1968) T. WOODHEAD
- S.R Sahasra BUDHE (2009 2010) Irrigation Engineering.
- The TRRL East African Flood model, by D. Fiddes
- Design of small canal structures (1978) ,by Aj Aisenbreg,jr etal
- Irrigation and water resources Engineering , by G.L Asawa , New delhi
- Planning of water intake structures for irrigation(1978),by Helmut lanterjung/Gangolf schimidt Eschborn
- FAO design manual (2002), by Andreas P. Savya, Karen Frenken
- 1<sup>st</sup> basic course of hydrology(1979) Institute for Hydraulic Engineering III at the Karlsruhe university.